




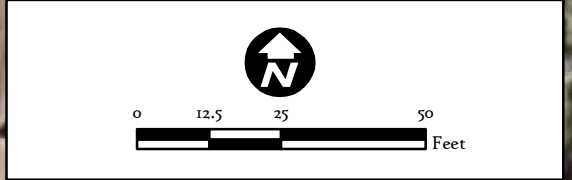


-  compressor box
-  fountain
-  fountain panel
-  inflow pipe
-  outflow pipe



**Lake Information:**  
 Area: 0.5 Acres  
 Max Depth: 6.3 ft  
 Mean Depth: -2.73 ft  
 Volume: 449,150 gallons - 1.38 acre/feet

**Mapping Information:**  
 Data Collection Performed: February 2009  
 GPS: Mapping Grade (sub-foot accuracy)  
 Points Collected: 1,788  
 Lake Level: Full Pool



# Staples Mill Chase - Contour Map

Virginia Beach, Virginia  
 February 2009



Copyright © 2009 Cabela's Trophy Properties, LLC. All rights reserved. No portion of this map may be photocopied, electronically stored or reproduced in any manner without written permission from Cabela's Trophy Properties, LLC. Reasonable efforts have been made by Cabela's Trophy Properties, LLC ("Cabela's") to verify that this map accurately interprets the source data used in its preparation; however, a degree of error is inherent in all maps, and this map may contain omissions and errors in scale, resolution, rectification, positional accuracy, development methodology, interpretation of source data, and other circumstances. CABELA'S MAKES NO WARRANTIES OF ANY KIND, EITHER EXPRESS OR IMPLIED, INCLUDING THE WARRANTIES OF MERCHANTABILITY AND FITNESS FOR A PARTICULAR PURPOSE. CABELA'S SHALL NOT BE LIABLE TO ANY PERSON UNDER ANY LEGAL OR EQUITABLE THEORY FOR DAMAGES ARISING OUT OF THE USE OF THIS MAP, INCLUDING, WITHOUT LIMITATION, FOR DIRECT, CONSEQUENTIAL OR INCIDENTAL DAMAGES. This map is date specific and is intended for use only at the published scale. Nothing in this map implies the right to use private property, which may lie within or be bounded by the waters shown on this map. Do not use this map for marine navigation, swimming, diving, or other related activities, as it does not depict all information necessary to perform these functions safely.